
Application Number: MO/2016/1563

2012-13 Aerial Photos

Aerial 1: Bury Hill Wood





2012-13 Aerial Photos



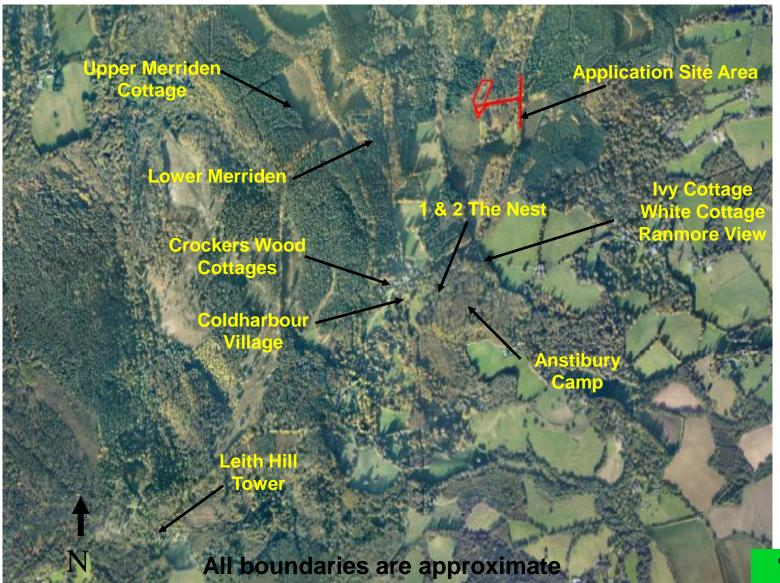
Aerial 2 : Bury Hill Wood







Aerial 3 : Bury Hill Wood







Page 153



Aerial 4 : Bury Hill Wood



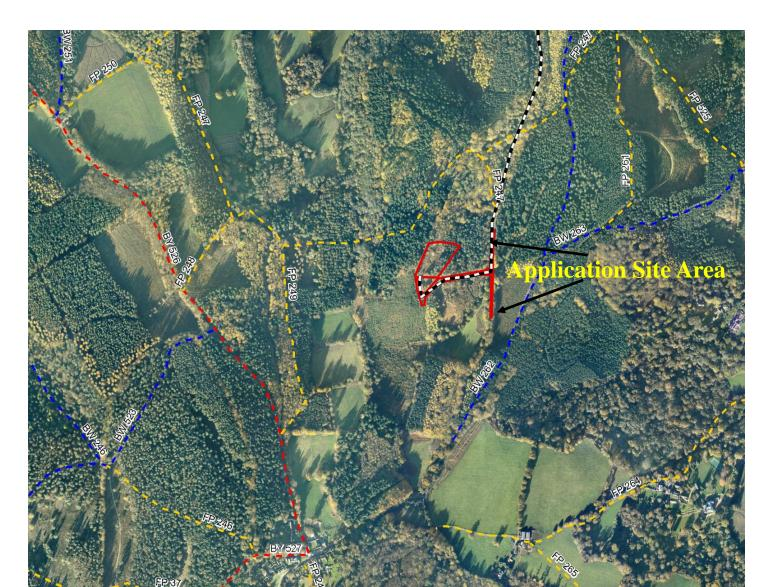




Photo 1: Site access with Coldharbour Lane





Photo 2 : Site access with Forestry Commission barrier set back from site access SURREY





Photo 3: The existing access track as was prior to November 2016






Photo 4: The existing access track July 2017





Page 159

Photo 5: View across proposed site from the northern boundary prior to November 2016







Photo 6: View of Site following protestor clearance July 2017





Photo 7 : Site of the proposed flare pit





Application Number: MO/2016/1563

Photo 8: View towards proposed site from the roadside opposite Ivy, White and Ranmore View Cottages









Photo 9: View of Coldharbour Lane within the sunken lane








Photo 10: Protestor dug tunnel entrance:





Photo 11 - protestor tunnel location





Photo 12 - protestor constructed structure

