### **2019 Aerial Photos**



Aerial 1: Land at the Chalk Pit, Epsom

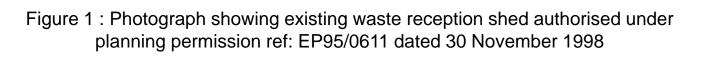


### **2019 Aerial Photos**



Aerial 2: Land at the Chalk Pit, Epsom









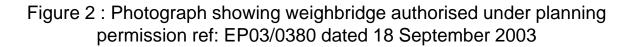


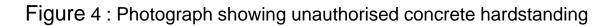




Figure 3 : Photograph showing existing retaining wall authorised under planning permission ref: EP08/0417 dated 25 July 2008

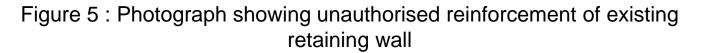






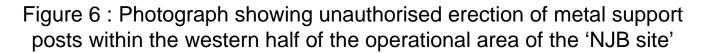


















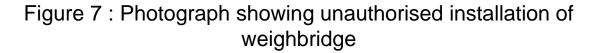






Figure 8 : Photograph showing unauthorised mechanical picking station







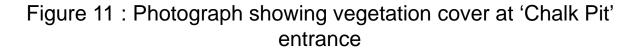




Figure 10: Photograph showing footway along southern side of College Road





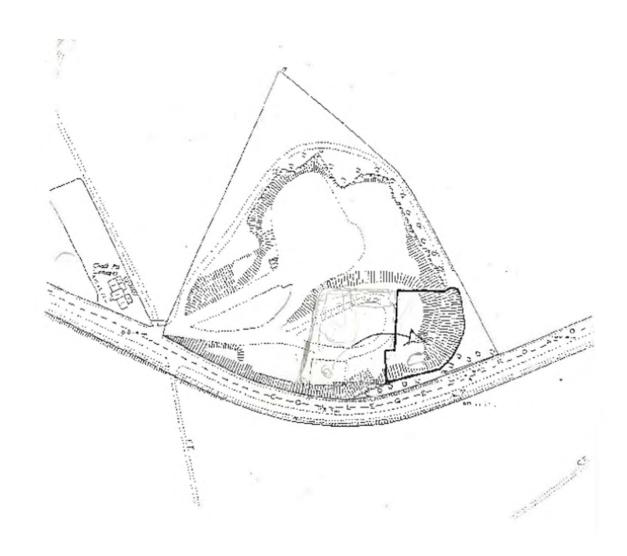






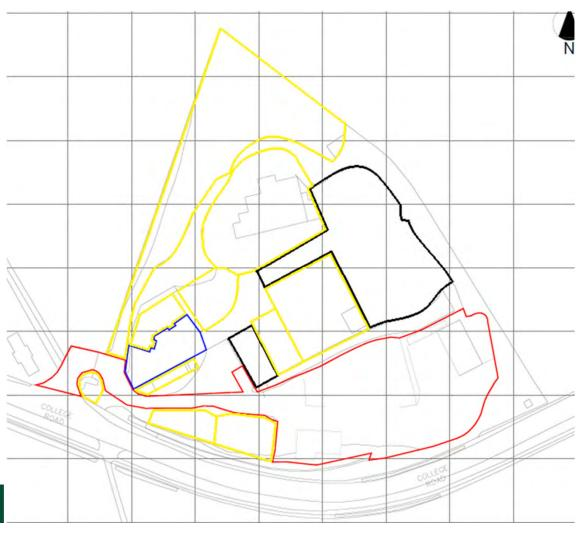
# Drawing Ref. APF/X/95/B3600/002321 – Dept of Environment plan referred in Certificate of Lawful Development dated 5 May 1985





## Drawing Ref. N/A Diagram of areas on the wider Chalkpit site





Кеу	
Area bounded red	Application site
Area bounded blue	Within applicant's control
Areas bounded black	Other authorised waste management sites
Areas outlined in yellow	Other operations over which the County Planning Authority has no control

### Drawing Ref. N/A



